

# On Estimating Global Monthly Carbon Dioxide Fluxes by Region, utilizing the observational data obtained by the Greenhouse gases Observing SATellite "IBUKI" (GOSAT)

### October 28, 2011

National Institute for Environmental Studies (NIES) Ministry of the Environment, Japan (MOE) Japan Aerospace Exploration Agency (JAXA)

Tatsuya Yokota, Head, Satellite Remote Sensing Section Center for Global Environmental Research (CGER), NIES (+81-29-850-2550) Shamil Maksyutov, Head, Biogeochemical Cycle Modeling and Analysis Section, Center for Global Environmental Research (CGER), NIES (+81-29-850-2212)

Yutaka Matsuzawa, Director, Office for Global Environment Research, MOE (+81-3-3581-3351: ext. 6730), Midori Sasaki, Deputy Director (ext. 6731), Taro Kawasato, Chief (ext. 6735)

Public Affairs, Press Group, JAXA (+81-50-3362-4374)

The Ministry of the Environment Japan, the National Institute for Environmental Studies, and the Japan Aerospace Exploration Agency jointly conduct the GOSAT Project. GOSAT itself was launched on January 23, 2009.

Using observational data from GOSAT and ground-based data, the estimation of monthly regional  $CO_2$  sources and sinks (net fluxes) and their uncertainty was carried out. It was demonstrated that the  $CO_2$  concentration data retrieved from GOSAT soundings can reduce the uncertainty of fluxes estimated from ground-based data alone.

The outcomes of this research were published in the Meteorological Society of Japan's Scientific Online Letters on the Atmosphere (SOLA) on October 29, 2011. These estimations will now be disseminated to affiliated researchers selected by means of GOSAT Research Announcements. Following the assessment and validation of these results by the researchers, the improved flux data will be made available to the general public.

### 1. Summary of the achievement

## (1) Improved precision of CO<sub>2</sub> source/sink (flux) estimates

Monthly  $CO_2$  sources and sinks (net fluxes) in 64 subcontinental-scale regions over a 12 month period from June 2009 to May 2010 were estimated using both  $CO_2$  concentrations retrieved from the soundings of the Greenhouse gases Observing SATellite "IBUKI" (GOSAT) and the published ground-based  $CO_2$  values (Note 1). It has been confirmed that uncertainties in  $CO_2$  flux estimates can be reduced significantly (as much as by about 50%) with the addition of the GOSAT data to the ground-based monitoring data (refer to the attached document for more detail). This constitutes the first concrete demonstration of the utility of satellite data in estimating global  $CO_2$  fluxes. This result was published as a scientific paper in the Scientific

Online Letters on the Atmosphere (SOLA) issued by the Meteorological Society of Japan on October 29, 2011.

### (2) Contribution of the CO<sub>2</sub> flux estimation with GOSAT data

i) With the addition of the GOSAT observational data to the ground-based monitoring data, significant uncertainty reduction was achieved in the monthly regional  $CO_2$  flux estimates. It is expected that continuous  $CO_2$  monitoring by GOSAT and further refinement of the data processing methods will lead to effective monitoring of variations in monthly regional  $CO_2$  fluxes.

ii) In particular, uncertainties of  $CO_2$  fluxes estimated for South America, Africa, the Near and Middle East, and Asia have been reduced by as much as about 50% (annual average) with the addition of the GOSAT data to the ground-based monitoring data.

iii) The seasonal trends of summertime  $CO_2$  uptake associated with plant photosynthesis and wintertime  $CO_2$  emission in high latitudinal regions of the northern hemisphere are broadly consistent with past findings. It is expected that the response of terrestrial biosphere to future climate change, in terms of changes in flux amounts, may be detected in its early stage with continuing observation by GOSAT and further refinements in the data processing methods.

iv) The global annual flux for the period of June 2009 to May 2010 was evaluated at around 4 gigatons of carbon per year, which is almost equivalent to the values calculated from the growth rates of  $CO_2$  concentrations in the atmosphere for this period. The validity of this annual flux and the contributions of anthropogenic emissions or fluxes of natural origin will be the subject of further investigations.

v) Monthly fluxes calculated from the GOSAT data and the ground-based monitoring data in some regions show differences to those calculated from only the ground-based monitoring data. It is expected that continuous monitoring by GOSAT and further research undertakings will yield further understanding of the  $CO_2$  flux behavior.

### 2. Next steps

(1) Evaluation and verification of the results of  $CO_2$  flux estimation by overseas research institutes and researchers in the carbon cycle research field.

The 64-regional monthly flux estimates will be disseminated to affiliated researchers selected by means of GOSAT Research Announcements for Principal Investigators, in order for these estimates to be evaluated and verified. In addition we will evaluate the accuracy and consistency of the results by means of comparisons with independent flux estimation results from overseas

research groups. At the same time, suggestions from researchers worldwide engaged in this field will be collected by means of international workshops and meetings. On the basis of these results, we intend to make improvements as they prove necessary, and thereafter the monthly regional  $CO_2$  fluxes will be recalculated (Note 3). With this improved  $CO_2$  flux data product, the product of the three-dimensional distributions of  $CO_2$  concentration (Note 4) will be prepared and released to the general public.

### (2) Ongoing development of the GOSAT follow-on

With this first demonstration of the utility of the GOSAT data, we seek to expand the contribution of GOSAT to carbon cycle research, global environmental monitoring, and climate change policy making. The MOE, NIES and JAXA have begun investigations aimed at the development of a GOSAT follow-on – one with enhanced capacities for efficient measurements. A launch date has been set for around 2016 at the earliest.

The GOSAT follow-on would carry an advanced Fourier Transform Spectrometer in order to increase the number of measurements. Furthermore, improvements will be made in the data processing algorithms and flux estimation models in order to obtain more precise flux estimates.

With the planned launch of a satellite Orbital Carbon Observatory 2 (OCO-2) by the United States in the near future, we intend to continue to collaborate and cooperate internationally with these communities on the measurement of greenhouse gases from space.

#### [Contact Information]

# Data analysis results, and GOSAT data:

Dr. Tatsuya Yokota, Head, Satellite Remote Sensing Research Section, CGER, NIES / NIES GOSAT Project Leader Phone: +81-29-850-2550

Dr. Shamil Maksyutov, Head, Biogeochemical Cycle Modeling and Analysis Section, CGER, NIES / NIES GOSAT Project Sub-Leader Phone: +81-29-850-2212

# GOSAT, onboard sensors, and observation status:

Mr. Masakatsu Nakajima
Satellite Applications and Promotion Center,
Space Applications Mission Directorate, JAXA/ GOSAT Mission Manager, Phone: +81-50-3362-6130

(Note 1) Published global CO<sub>2</sub> data from NOAA/ESRL/GMD as GLOBALVIEW-CO2 2011. (Ref. http://www.esrl.noaa.gov/gmd/ccgg/globalview/co2/co2\_intro.html) Expressed as "GV data" in the attached document.

- (Note 2) Online journal of Scientific Online Letters on the Atmosphere (SOLA) issued by the Meteorological Society of Japan
  Title of the paper: On the benefit of GOSAT observations to the estimation of regional CO<sub>2</sub> fluxes
  Authors: H. Takagi, T. Saeki, T. Oda, M. Saito, V. Valsala, D. Belikov, R. Saito, Y. Yoshida, I. Morino, O. Uchino, R. J. Andres, T. Yokota, and S. Maksyutov Bibliography: SOLA, 2011, Vol. 7, 161-164, doi:10.2151/sola.2011-041
- (Note 3) This will be released as the Level 4A product of the GOSAT standard data products.
- (Note 4) This will be released as the Level 4B product, 3D distribution of CO<sub>2</sub> concentration at intervals of 6 hours in every 2.5 degree mesh, of the GOSAT standard data products.

Appendix

### On the estimation of regional CO<sub>2</sub> fluxes from GOSAT observations

The GOSAT Project, a joint undertaking of the Ministry of the Environment Japan, the National Institute for Environmental Studies, and the Japan Aerospace Exploration Agency, has been providing the general public with the global distribution of  $CO_2$  concentrations (column-averaged dry air mole fractions of  $CO_2$ , or  $X_{CO2}$ ) retrieved from GOSAT data obtained over clear-sky regions.

Researchers of the Project estimated regional CO<sub>2</sub> fluxes from data collected in the networks of surface CO<sub>2</sub> measurement sites and the GOSAT  $X_{CO2}$  retrievals via inverse modeling. Until recently, regional CO<sub>2</sub> fluxes have been inferred from the ground-based network data (about 200 sites around the globe). Since many of the measurement sites are located over the developed nations, the uncertainty of fluxes estimated for regions away from the observation networks was sizable. This time, the researchers evaluated the degree to which the GOSAT  $X_{CO2}$  retrievals contribute to reducing the uncertainty of the regional fluxes. Their findings appeared in the Scientific Online Letters on the Atmosphere, a publication by the Meteorological Society of Japan, on October 29, 2011 (available at http://www.jstage.jst.go.jp/article/sola/7/0/161/\_pdf). The results are outlined below.

### 1. Method

The  $CO_2$  fluxes were estimated for 64 subcontinental-scale regions on a monthly basis over a one-year period between June 2009 and May 2010 from

1. ground-based network data (GLOBALVIEW-CO2<sup>1</sup>; hereafter denoted as GV)

2. both the GV data and GOSAT  $X_{CO2}$  retrievals.

The GV data available at the timing of submitting the research letter manuscript contained data until December 2009. The estimation was therefore performed using GV data extrapolated to the year 2010. The results shown below are based on a newly updated GV data that covers the entire analysis period. The GOSAT  $X_{CO2}$  retrievals, which were found to be negatively biased, were corrected based on the result of GOSAT data validation activities<sup>2</sup>. Prior to the use in inverse modeling, these corrected  $X_{CO2}$  values were gridded to 5°×5° cells and averaged on a monthly basis. The GV data were also monthly-averaged.

In the analysis, the rate of uncertainty reduction (UR) in percent attained via adding GOSAT  $X_{CO2}$  retrievals to GV data was calculated as

$$\mathrm{UR} = \left(1 - \frac{\sigma_{GV + GOSAT}}{\sigma_{GV}}\right) \times 100$$

where  $\sigma_{GV}$  and  $\sigma_{GV+GOSAT}$  denote the uncertainty of a monthly flux estimated from GV data only and from both GV dataset and GOSAT X<sub>CO2</sub> retrievals, respectively.

#### 2. Results

Figure 1 shows annual means of the regional uncertainty reduction rates. Pronounced reductions, as much as about 50%, were found in the uncertainty of fluxes estimated for regions in South America, Africa, Middle East, and Asia, where the sparsity of the ground-based measurement sites is most evident.

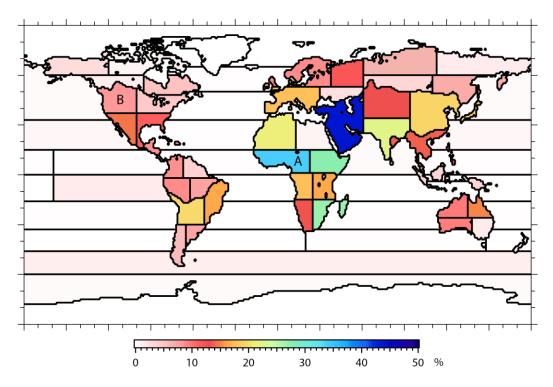


Figure 1. The rate of reduction in the uncertainty of monthly surface  $CO_2$  flux estimates, attained via the addition of GOSAT  $X_{CO2}$  retrievals to the dataset of GLOBALVIEW surface observations. The values shown are annual means over the June 2009-May 2010 analysis period.

Shown in Figure 2 is the time series of the monthly uncertainty reduction rate and fluxes estimated from GV data and from both GV data and GOSAT  $X_{CO2}$  retrievals. Two regions, south-western tropical Africa (marked as A in Fig. 1; top panel in Fig. 2) and north-western temperate North America (B in Fig. 1; bottom panel in Fig. 2), are contrasted here. South-western tropical Africa and north-western temperate North America represent regions where ground-based measurement sites are sparse and dense, respectively. The lines in the figure show fluxes estimated from GV data (red) and from both GV data and GOSAT  $X_{CO2}$  retrievals (blue). The vertical bars (gray) indicate the monthly uncertainty reduction rate. The uncertainty associated with the estimated fluxes is shown with error bars. The green line and the shade behind indicate the value of a priori flux and its uncertainty used in inverse modeling. The GV-based monthly fluxes estimated for south-western tropical Africa (red) are associated with large uncertainty since the estimation of the fluxes is based on measurements taken distant from the region. By introducing GOSAT  $X_{CO2}$  retrievals to GV data, the uncertainty of the fluxes was reduced significantly (blue error bar). In contrast, a relatively large number of ground-based measurement sites are located within and nearby

north-western temperate North America. In addition, the data obtained at these sites are higher in precision than GOSAT  $X_{CO2}$  retrievals. Therefore, they have larger influence in determining the region's flux. Because of this, the fluxes and their uncertainty estimated from GV data and from both GV data and GOSAT  $X_{CO2}$  retrievals are nearly identical over the analysis period. GOSAT  $X_{CO2}$  retrievals are particularly beneficial in reducing the uncertainty of fluxes estimated for regions in Africa, South America, Middle East, and Asia.

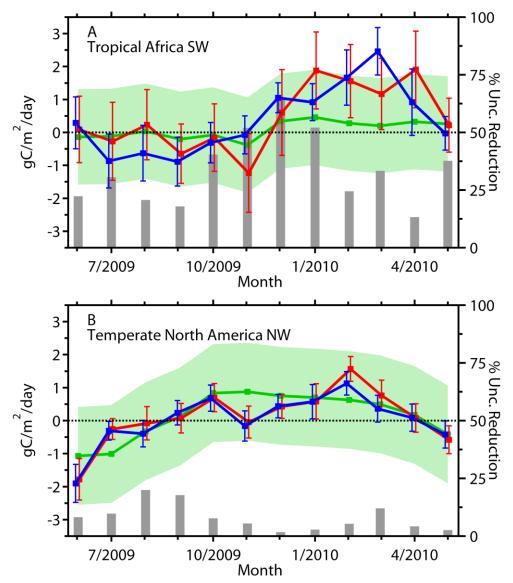


Figure 2. The time series of a priori flux (green), fluxes estimated from GV (red), a posteriori flux estimated from both GV data and GOSAT  $X_{CO2}$  retrievals (blue), and the uncertainty reduction rate (gray vertical bars). The green shade indicates the uncertainty of a priori flux. The error bar (red and blue) shows the uncertainty of the estimated flux. Results for south-western Tropical Africa (A; top panel) and north-western Temperate North America (B; bottom panel) are shown.

The 64-regional fluxes estimated from GV data and GOSAT  $X_{CO2}$  retrievals are shown in Figure 3. The results for summer (July 2009), fall (October 2009), winter (January 2010) and spring (April 2010) are presented. Seasonal trends seen in the fluxes of high latitudinal regions in the Northern Hemisphere are broadly consistent with past findings.

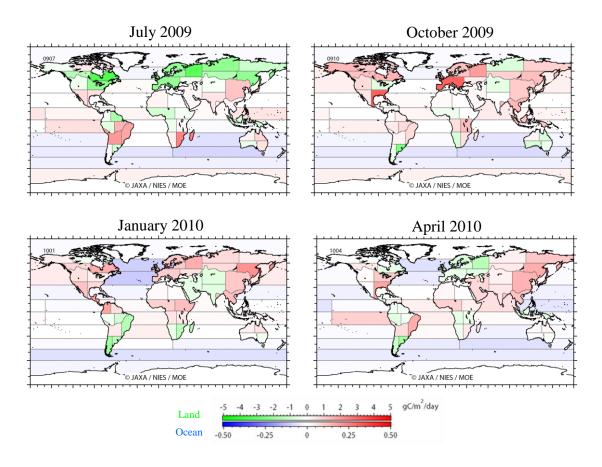


Figure 3. 64-regional fluxes estimated from both GV data and GOSAT  $X_{CO2}$  retrievals. Results for summer (July 2009), fall (October 2009), winter (January 2010) and spring (April 2010) are shown.

#### 3. Plans

For evaluation purposes, the GV-GOSAT based flux data described above are released on October 28th to researchers in the field of carbon balance estimation and atmospheric transport modeling whose research proposals were adopted during the past GOSAT Research Announcements. It is also planned that these flux estimations are intercompared with those obtained at several other research institutes overseas for data quality check. The result of these evaluation studies will be reflected in improving the data processing algorithms. The release of the 64-regional fluxes (the Level 4A data product) and the three-dimensional  $CO_2$  distributions (the Level 4B data product) simulated with the 64-regional fluxes to the general public follows after the completion of these data evaluation and improvement processes. The temporal coverage of these data products will be extended after an annual update of GV data.

The Ministry of the Environment Japan, the National Institute for Environmental Studies, and the Japan Aerospace Exploration Agency will continue with the cooperative effort in providing the general public with the GOSAT data products. The three parties recently initiated the preparation of developing a GOSAT follow-on.

References

- GLOBALVIEW-CO2 (2011), Cooperative Atmospheric Data Integration Project Carbon Dioxide. CD-ROM, NOAA ESRL, Boulder, Colorado (Also available on Internet via anonymous FTP to ftp.cmdl.noaa.gov, Path: ccg/co2/GLOBALVIEW).
- Morino, I., Uchino, O., Inoue, M., Yoshida, Y., Yokota, T., Wennberg, P. O., Toon, G. C., Wunch, D., Roehl, C. M., Notholt, J., Warneke, T., Messerschmidt, J., Griffith, D. W. T., Deutscher, N. M., Sherlock, V., Connor, B., Robinson, J., Sussmann, R., and Rettinger, M. (2011), Preliminary validation of column-averaged volume mixing ratios of carbon dioxide and methane retrieved from GOSAT short-wavelength infrared spectra, Atmos. Meas. Tech., 4, 1061-1076, doi:10.5194/amt-4-1061-2011.